Clim. Past Discuss., 4, 1219–1235, 2008 www.clim-past-discuss.net/4/1219/2008/ © Author(s) 2008. This work is distributed under the Creative Commons Attribution 3.0 License.



Climate of the Past Discussions is the access reviewed discussion forum of Climate of the Past

The 8.2 ka cooling event related to extensive melting of the Greenland Ice Sheet

H. Ebbesen¹, A. Kuijpers¹, M. Moros², J. Lloyd³, M.-S. Seidenkrantz⁴, and S. Troelstra⁵

¹Geological Survey of Denmark and Greenland, Denmark

²Institute for Baltic Sea Research, Warnemünde, Germany

³Department of Geography, University of Durham, UK

⁴Institute of Geology, Aarhus University, Denmark

⁵Department of Paleoclimatology and Geomorphology, Vrije Universiteit, The Netherlands

Received: 3 September 2008 - Accepted: 11 September 2008 - Published: 27 October 2008

Correspondence to: H. Ebbesen (heb@geus.dk)

Published by Copernicus Publications on behalf of the European Geosciences Union.

1219

Abstract

The North Atlantic cooling event at 8200 calibrated (cal) yr BP has been attributed to effects of an extensive freshwater discharge from the Hudson Strait (Barber et al., 1999; Leverington et al., 2002). Here we present sedimentary records from 5 cores collected

- ⁵ from the Greenland shelf. These document high magnetic susceptibility (MS) values related to massive silt deposition, which is ascribed to large-scale melt water outflow from the Greenland Ice Sheet (GIS) spanning the centuries before 8200 cal yr BP and ending after 8000 cal yr BP. XRF trace element composition and foraminiferal fauna's provide additional evidence for excessive melt-water production, which can be related
- to early Holocene warming of the circum-Arctic region including Greenland. Planktonic foraminiferal fauna data from the southern Davis Strait indicate the widespread presence of negative salinity anomalies reaching far offshore Greenland. Significant freshening of surface waters around Greenland prior to 8200 cal yr BP must have led to a slowdown of the deep-water formation which thus implies that significant melting
- ¹⁵ of the GIS should be taken into account when discussing driving mechanisms behind the 8200 cal yr BP cooling event.

1 Introduction

Today we witness that melting of the GIS is a very important issue when discussing possible future climatic changes. Rising global average temperature may result in in-

- creased ice sheet melting and this process may even accelerate in the future. From 1979 to 2002 the area of the inland ice influenced by melting became enlarged by 16% (Steffen et al., 2004). Satellite observations tell us that during the last decade ice discharge from GIS has led to a doubling of the annual ice sheet mass deficit (Rignot et al., 2006). During the past decades the temperature of the Arctic region has increased
- twice as much as in the rest of the world (ACIA, 2004), demonstrating that the Arctic region has the highest sensitivity to future changes (Overpeck et al., 1997). Thus, today

we recognize melting of GIS as an important factor in future climate scenarios, not only because of sea-level rise, but also due to its possible impact on North Atlantic thermohaline circulation, which may eventually result in marked cooling of the North Atlantic. Past climate reconstructions, in fact, attribute marked regional cooling to the effect of

- ⁵ melt-water discharge into the North Atlantic, which may provide a possible analogue also for future climate scenarios. For the early Holocene, evidence of such a North Atlantic cooling episode was first discovered in Greenland ice cores (Johnsen et al., 1992). This 8200 cal yr BP cooling event has afterwards been recognized in records from several sites in the North Atlantic region (Klitgaard-Kristensen et al., 1998; Rise-
- ¹⁰ brobakken et al., 2003; Rohling and Pälike, 2005). A generally accepted explanation for the origin of this event is a massive fresh-water discharge from the Hudson Strait, Canada, where large glacial lakes drained during the period around 8200 cal yr BP (Barber et al., 1999; Leverington et al., 2002). Only limited attention has, however, been given to the possible role of melting of the GIS, which represents the largest ice
- ¹⁵ mass of the Northern Hemisphere since the early Holocene. Here we present early Holocene high-resolution records from sediment cores collected in Greenland coastal waters. Our data indicate strongly enhanced melt-water production from Greenland in the period immediately preceding 8200 cal yr BP.

2 Results and discussion

- We have analyzed the sedimentary records of the time interval around 8200 cal yr BP in the Greenland cores in order to find possible evidence of a GIS melt-water discharge maximum in relation to the 8200 cal yr BP event. The magnetic records from the studied sediment cores (Fig. 1a) reflect lithological variations, with high values of MS being here indicative of significant discharge of (suspended) matter associated with exten-
- sive melt-water plumes from the GIS. In fact, all cores show massive silt deposition with maximum values of MS in the period immediately prior to 8200 cal yr BP (Fig. 2c, d, e). Interestingly, the maximum values of MS reflecting melt-water discharge ap-

1221

pear at different times when comparing the core records from Disko Bugt and Ameralik Fjord. At the southern location, Ameralik (Fig. 1a), the maximum melt-water discharge occurred early (8700 cal yr BP), while it appears around 8250 cal yr BP in the two cores from Disko Bugt. After these maxima in melt-water discharge in all three cases the MS

- values gradually decreased during the centuries following 8200 cal yr BP (Fig. 2c, d, e). This suggests a decreasing melt-water production associated with slower retreat of Greenland glaciers, terminating at first in the southernmost core (8000 cal yr BP, Fig. 2e). In the cores from Disko Bugt this occurred around 7750 cal yr BP (Fig. 2d) and 7200 cal yr BP, respectively (Fig. 2c). When comparing the setting of these latter
- two cores, it can be noted that the youngest age is found for the core located off the presently active, marine-based Jakobshavn Isbrae, whereas the other core record illustrates melt-water outflow conditions in a fjord more to the southeast and probably reflects an earlier change from a marine-based to an onshore ice margin position. Elevated XRF values of land-derived trace elements iron and titanium (Fig. 3h and
- i) in the Ameralik Fjord core DA04-41P during this particular period confirm the melt water outflow from the GIS. The analysis of benthic foraminifera from the same area (Ameralik) (Fig. 3a–f) also supports the theory of extensive melt-water outflow prior to 8200 cal yr BP. Dominance of the species *Elphidium (E) excavatum* and *Cassidulina (C) reniforme* confirm a very cold and unstable environment at the seafloor (Steinsund
- et al., 2000) from 8350–7800 cal yr BP (Fig. 3g, f). *E. excavatum* has been found to dominate areas influenced by high glacial melting (Korsun and Hald, 2000). Enormous amounts of melt water before 8200 cal yr BP presumably led to the formation of a thick, low-salinity upper water mass preventing vertical mixing of the water column leading to poor bottom water ventilation. It implies that the warmer, more saline Irminger Sea
- ²⁵ Water (ISW) entrained at subsurface depth by the West Greenland Current (WGC) did not cross the sill (120 m) at the entrance of the Ameralik Fjord. The low frequency of the species *Astrononion (A) gallowayi* (Fig. 3e) confirm a low bottom current activity (Rytter et al., 2002) prior to 8200 cal yr BP supporting a period characterised by a significant melt water (surface) outflow.

After 7800 cal yr BP the fauna changed dramatically (Fig. 3) indicating significant hydrographic changes. The distinct decrease of *E. excavatum* and *C. reniforme* (Fig. 3g, f), and simultaneous increase in *Globobulimina* (*G) auriculata* (Fig. 3c) and in general foraminiferal production (flux, Fig. 3b) indicate a higher food availability probably

- ⁵ through increased primary production and a significant improvement of foraminiferal living conditions. At the same time the abundance of *A. gallowayi* (Fig. 3e) increase indicating bottom current activity. The species *Nonionellina* (*N*) *labradorica* (Fig. 3d) is also frequent, which suggests the nearby presence of water mass boundaries. Concurrently, the diatom flora indicates warming of the surface waters (Ren et al., 2008).
- ¹⁰ This change in the benthic foraminiferal and diatom assemblages coincide with the significant drop in MS and the simultaneously decrease in land-derived trace elements (Fig. 3h and i) seen at 7800 cal yr BP. These data thus confirm a stronger inflow of ISW into the fjord combined with a marked decrease in melt-water discharge. This may, amongst others, be linked here to a retreat of originally marine-based glaciers. The
- ¹⁵ significant change in the foraminiferal fauna and MS records with various proxies not returning to values found prior to 7800 cal yr BP (Fig. 3) implies that the hydrographic conditions associated with massive melt-water discharge from nearby glaciers did not re-appear.

Lower resolution MS records have previously been published from South Greenland (Igaliku Fjord, PO 243-451) (Kuijpers et al., 1999; Lassen et al., 2004) and from the shelf off Southeast Greenland (DS97-4P) (Kuijpers et al., 2003) (Fig. 1a). The MS data of these two cores (Fig. 2a, b) show the same pattern as found west off Greenland. Both records clearly show maximum values prior to 8200 cal yr BP, pointing to a significant deposition of suspended matter related to a strong melt-water discharge.

25 Similarly as off West Greenland (Fig. 2c-e), the records from these southern sites display a gradual upward decrease in MS values indicating a decreasing melt-water discharge. A large-scale meltwater impact on ocean currents off the shelf of South Greenland between ca. 8400 and 7800 cal yr BP is also demonstrated by the trace element composition of a sediment core retrieved from Eirik Drift (Carlson et al., un-

1223

published data). A marked glacier retreat and an associated enhanced melt-water production prior to 8400 cal yr BP has been identified from adjacent regions in the Arctic, in particular from the Nares Strait region (Mudie et al., 2004). In the Spitsbergen region sea-surface temperatures (Ebbesen et al., 2007; Sarnthein et al., 2003)

- ⁵ show a significant cooling already at 8800 cal yr BP. This cooling does not occur as a short event like the 8200 cal yr BP but spans a longer period, presumably related to a southward expansion of Arctic Water masses (Ebbesen et al., 2007). A planktic foraminiferal record from southern Davis Strait (core DA04-31P) supports the scenario of a large-scale melt water episode affecting waters around Greenland around 8200 to
- ¹⁰ 8000 cal yr BP (Fig. 4). The relatively high amount of *T. quinqueloba* and high productivity of planktic foraminifera around 8200–8000 cal yr BP (Fig. 4c and d) bear witness of a frontal zone nearby, possibly the front between WGC-entrained Polar Water/melt water masses and more saline, Atlantic-derived (ISW) water masses from the central Labrador Sea (Fig. 1b). After 8000 cal yr BP the foraminiferal assemblage changed and
- ¹⁵ productivity decreased suggesting a frontal retreat towards Greenland, where today it is found over the shelf (Fig. 4d). Around 7800 cal yr BP the melt water front had moved inshore into the fjords (Fig. 1b).

It is noteworthy that neither of these records shows an actual cooling event at 8200 cal yr BP, even though several of them yield a sufficiently high resolution to detect

- ²⁰ this event. Sediment cores from along the eastern margin of North America, including the Hudson Strait showed no evidence for a change in the surface and deep ocean environment around the cold event (Keigwin et al., 2005), even though the sites should have been directly affected by a fresh-water discharge from the glacial lakes in North America. In fact, the 8200 cooling event has only been found as a spike in areas of the
- North Atlantic directly influenced by the North Atlantic Current, but not in those areas mainly influenced by the East and West Greenland Current or by the Baffin-Labrador Current system. These currents are all characterised by the presence of a low-salinity, cold surface water layer and are often ice-loaded, which may exclude recording of a cooling event as observed elsewhere in the North Atlantic.

Studies along the eastern margin of North America (Keigwin et al., 2005) support conclusions from an earlier research (Kaufmann et al., 2004) stating that the timing of the Holocene Thermal Optimum around Hudson Bay was significantly delayed (until ca 7000 cal yr BP) when compared with Alaska and northwest Canada (beginning ca

⁵ 11 000 cal yr BP). Our results provide additional evidence for the widespread presence of a thick and cold, low-salinity melt-water layer offshore Greenland and north-eastern Canada from well before 8200 cal yr BP to shortly after that time. This scenario is supported by studies dealing with Labrador Sea Water formation (Hillaire-Marcel et al., 2001) showing that in the early Holocene Labrador Sea deep convection did not occur before ca. 7500 cal yr BP.

Thus, the marine records from Greenland and Spitsbergen indicate that melt water and low-salinity water masses expanded in both regions prior to 8200 cal yr BP. This can be related to early Holocene warming of the circum-Arctic region including Greenland, which led to enhanced GIS and glacier melting around the Arctic. Subsequent

- ¹⁵ marked freshening of the East and West Greenland Current system as well as the Baffin-Labrador Current region led to slowdown of high-latitude deep convection and thus contributed to North Atlantic cooling. We emphasize that we do not exclude the drainage of the glacial lakes in North America as a possible mechanism for eventually causing the spike of the 8200 cooling event. We propose, however, large-scale melting
- of the GIS prior to 8200 cal yr BP as an additional, important factor to be taken into account when discussing and modelling driving mechanisms behind this early Holocene North Atlantic cooling event.

Acknowledgements. Funding was provided by the Carlsberg Foundation, The Geological Survey of Denmark and Greenland (GEUS) and the Danish Natural Science Research Council (Grant 21-04-0336 to AKU and MSS).

1225

References

- Barber, D. C., Dyke, A., Hillaire-Marcel, C., Jennings, A. E., Andrews, J. T., Kerwin, M. W., Bilodeau, G., McNeely, R., Southon, J., Morehead, M. D., and Gagnon, J. M.: Forcing of the cold event 8200 years ago by catastrophic drainage of laurentide lakes, Nature, 400, 344–348, 1999.
- Leverington, D. W., Mann, J. D., Teller, J. T.: Changes in the bathymetry and volume of glacial Lake Agassiz between 9200 and 7700 ¹⁴C yr BP, Quat. Res., 57, 244–252, 2002.
- Steffen, K., Nghiem, S. V., Huff, R., and Neumann, G.: The melt anomaly of 2002 on the Greenland Ice Sheet from active and passive microwave satellite observations, Geophys. Res. Lett., 31(20), L20402, doi:10.1029/2004GL020444, 2004.
- Rignot, E. and Kanagaratnam, P.: Changes in the Velocity Structure of the Greenland Ice Sheet, Science, 311(5763), 986–990, 2006.
- Arctic Climate Impact Assessment (ACIA): Issued by the Fourth Arctic Council Ministrerial Meeting, Reykjavik, 2004.
- ¹⁵ Overpeck, J., Hughen, K., Hardy, D., Bradley, R., Case, R., Douglas, M., Finney, B., Gajevski, K., Jacoby, G., Jennings, A., Lamoureux, S., Lasca, A., MacDonald, G., Moore, J., Retelle, M., Smith, S., Wolfe, A., and Zielinski, G.: Arctic environmental change of the last four centuries, Science, 278, 1251–1256, 1997.
- Johnsen, S. J., Clausen, H. B., Dansgaard, W., Fuhrer, K., Gundestrup, N., Hammer, C. U., Iversen, P., Jouzel, J., Stauffer, B., and Steffensen, J. P.: Irregular glacial interstadials recorded in a new Greenland ice core, Nature, 359, 311–313, 1992.
- Klitgaard-Kristensen, D., Sejrup, H. P., Haflidason, H., Johnsen, S., and Spurk, M.: A regional 8200 cal. yr BP cooling event in northwest Europe, induced by final stages of the Laurentide ice-sheet deglaciation?, J. Quat. Sci., 13, 165–169, 1998.
- Pisebrobakken, B., Jansen, E., Andersson, C., Mjelde, E., and Hevrøy, K.: A high-resolution study of Holocene paleoclimatic and paleoceanographic changes in the Nordic Seas, Paleoceanography, 18(1), 1–14, 2003.
 - Rohling, E. J. and Pälike, H.: Centennial-scale climate cooling with a sudden cold event around 8,200 years ago, Nature, 434, 975–979, 2005.
- Cuny, J., Rhines, P. B., and Kwok, R.: Davis Strait volume, freshwater and heat fluxes, Deep-Sea Res. I, 52, 519–542, 2005.

Tang, C. C. L., Ross, C. K., Yao, T., Petrie, B., DeTracey, B. M., and Dunlap, E.: The circulation,

water masses and sea- ice of Baffin Bay, Prog. Oceanogr., 63, 183-228, 2004.

5

- Seidenkrantz, M.-S., Aagaard-Sørensen, S., Sulsbrück, H., Kuijpers, A., Jensen, K. G., and Kunzendorf, H.: Hydrography and climate of the last 4400 years in a SW Greenland fjord: implications for Labradors Sea Palaeoceanography, The Holocene, 17(3), 387–401, 2007.
- Stuiver, M., Reimer, P. J., and Reimer, R.: Calib radiocarbon calibration, Execute version 5.0.2 html, available online: calib.qub.ac.uk/calib/, 2006.
- Reimer, P.: Marine Reservoir Correction Database, Queens University Belfast, available online: intcal.qub.ac.uk/marine/, 2005.
- Steinsund, P. I., Polyak, L., Hald, M., Mikhailov, V., and Korsun, S.: Distribution of calcareous benthic foraminifera in recent sediments of the Barents and Kara Seas, J. Foraminiferal Res., 61–102, 1994.

Korsun, S. and Hald, M.: Seasonal dynamics of benthic foraminifera in a glacially fed fjord of Svaldbard, European arctic, J. Foraminiferal Res., 30(4), 251–271, 2000.

- Rytter, F., Knudsen, K. L., Seidenkrantz, M.-S., and Eiríksson, J.: Modern distribution of benthic foraminifera on the North Icelandic shelf and slope, J. Foraminiferal Res., 32, 217–244, 2002.
 - Ren, J., Jiang, H., Seidenkrantz, M.-S., and Kuijpers, A.: A diatom-based reconstructon of Early Holocene hydrographic and climatic change in a southwest Greenland fjord, Mar. Micropaleonthol., revised, 2008.
- ²⁰ Kuijpers, A., Abrahamsen, N., Hoffmann, G., Hühnerbach, V., Konradi, P., Kunzendorf, H., Mikkelsen, N., Thiede, J., and Weinrebe, W.: Climate change and the Viking-age fjord environment of the Eastern Settlement, South Greenland, Geology of Greenland Survey Bulletin, 183, 61–67, 1999.
- Lassen, S. J., Kuijpers, A., Kunzendorf, H., Hoffmann-Wieck, G., Mikkelsen, N., and Konradi, P: Late-Holocene Atlantic bottom-water variability in Igaliku Fiord. South Greenland. recon-
- P.: Late-Holocene Atlantic bottom-water variability in Igaliku Fjord, South Greenland, reconstructed from foraminifera faunas, The Holocene, 14(2), 165–171, 2004.
- Kuijpers, A., Troelstra, S. R., Prins, M. A., Linthout, K., Akhmetzhanov, A., Bouryak, S., Bachmann, M. F., Lassen, S., Rasmussen, T., and Jensen, J. B.: Late Quaternary sedimentary processes and ocean circulation changes at the Southeast Greenland margin, Mar. Geol., 195, 109–129, 2003.
- Mudie, P. T., Rochon, A., Prins, M. A., Soenarjo, D., Troelstra, S. R., Levac, E., Scott, D. B., Roncaglia, L., and Kuijpers, A.: Late Pleistocene-Holocene Marine Geology of Nares Strait Region, Palaeoceanography from Foraminifera and Dinoflagellate Cysts, Sedimentology and

1227

Stable Istopes, Polarforschung, 74(1–3), 169–183, 2004, appeared 2006.

- Ebbesen, H., Hald, M., and Eplet, T.-H.: Lateglacial and Early Holocene climatic oscillation on the western Svalbard margin, European Arctic, Quat. Sci. Rev., 26, 1999–2011, 2007.
- Sarnthein, M., Van Kreveld, S., Erlenkeuser, H., Grootes, P. M., Kucera, M., Pflaumann, U., and
 Schulz, M.: Centennial-to-millennial-scale periodicities of Holocene climate and sediment injections off the western Barents shelf, 75° N, Boreas, 32, 448–461, 2003.
 - Keigwin, L. D., Sachs, J. P., Rosenthal, Y., and Boyle, E. A.: The 8200 year BP event in the slope water system, western subpolar North Atlantic, Paleoceanography, 20, PA2003, doi:10.1029/2004PA001074, 2005.
- Kaufmann, D. S., Ager, T. A., Anderson, N. J., Anderson, P. M., Andrews, J. T., Bartlein, P. J., Brubaker, L. B., Coats, L. L., Cwynar, L. C., Duvall, M. L., Dyke, A. S., Edwards, M. E., Eisner, W. R., Gajewski, K., Geirsdóttir, A., Hu, F., S., Jennings, A. E., Kaplan, M. R., Kerwin, M. W., Lozhkin, A. V., MacDonald, G. M., Miller, G. H., Mock, C. J., Oswald, W. W., Otto-Bliesner, B. L., Porinchu, D. F., Rühland, K., Smol, J. P., Steig, E. J., and Wolfe, B. B.: Holocene thermal maximum in the western Arctic (0–180° W), Quate. Sci. Rev., 23, 529–560, 2004.
- Hillaire-Marcel, C., de Vernal, A., Bilodeau, G., and Weaver, A. J.: Absence of deep-water formation in the Labrador Sea during the last interglacial period, Nature, 410, 1073–1077, 2001.

Table 1. A review of the AMS ¹⁴C dates from the marine cores, used and correlated to, in the present study. The individual age models for each core were performed by using linearly interpolation in all cases. The AMS ¹⁴C dates are to shown in Table 1. The radiocarbon ages were converted into calibrated years by using Calib version 5.0.2 (¹⁴) and a reservoir age correction of 400 years in accordance with ¹⁵.

Core ID (water depth)	core depth (cm)	lab. Ref	material dated	¹⁴ C age corrected 400 yr	1-sigma	95.4% (2 σ) cal age ranges	Age used (cal yr BP)	References
DA04-41P	675.5-676.5	AAR-10110	Shell (colus holboelli)	6739	43	7518-7694	7606	Present study
(744 m)	680-681	AAR-10111	Shell (bathyarca glacialis)	6808	43	7579-7773	7676	,
	765-767	AAR-10792	Benthic forams	7125	65	7854-8142	7998	
	790-793	AAR-10662	Benthic forams	7365	75	8051-8375	8213	
DA00-04	395	Poz-8141	Benthic forams	6120	40	6920-7150	7035	Moros
(256 m)	456	Poz-8143	Shell+Benthic forams	6320	40	7155-7344	7250	
	730	KIA23366	Benthic forams	6910	40	7667-7873	7770	
DS97-4P	42.5	UtC 10134	Planktic forams	5380	60	6014-6311	6163	Kuijpers et al. (2003)
(620 m)	92.5	UtC 10133	Planktic forams	6550	80	7300-7589	7445	
	132	UtC 10137	Planktic forams	8860	80	9797-10250	10 0 2 4	
DA00-06	430	KIA23024	Forams	7270	47	7640-7816	7713	Lloyd et al. (2005)
(363 m)	650	KIA23025	Forams	7430	70	7734-8018	7889	
	891	AAR6839	Bivalve	7843	72	8150-8420	8320	
PO243-451	99	AAR-5046	Plant	2235	45	2171-2453	2312	Kuijpers et al. (1999)
(304 m)	126	AAR-5047	Shell	7775	65	8506-8927	8717	Lassen et al. (2004)
DA04-31P	0-6	AAR-10681	Forams	965	40	792-1006	899	Present study
(2525 m)	38	AAR-9982	Forams	8020	65	8840-9245	9042	

1229

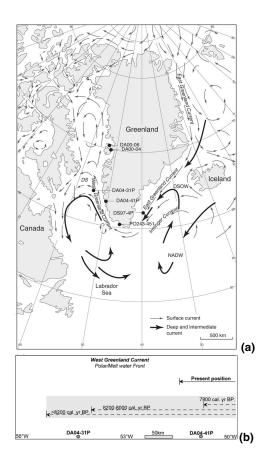
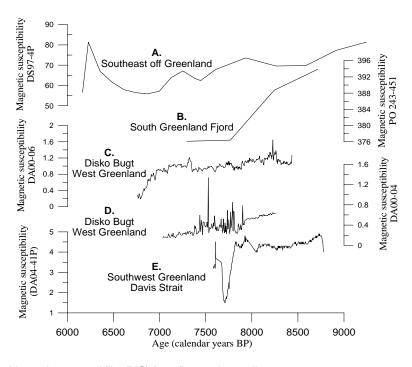


Fig. 1. (a) Location map of the North Atlantic region. The modern surface ocean circulation is shown here. DS; Davis Strait and NADW; North Atlantic Deep Water. The investigated marine sediment cores were collected at three sites off West Greenland. These data were compared with sedimentary records from marine cores collected in South Greenland (Igaliku Fjord core PO 243-451) and from the Southeast Greenland shelf (core DS97-04P). One of the West Greenland core sites is located in the Ameralik Fjord (Lysefjord, piston core DA04-41P) near Nuuk, and the two other sites are located further to the north in the Disko Bugt area (DA00-04 and DA00-06). In addition we support these data with a planktic record from DS (DA04-31P). Today the West Greenland core sites are mainly influenced by waters from the West Greenland Current (WGC). At the surface, the WGC transports cold, low-salinity water masses including glacier melt-water and Polar Water derived from the East Greenland Current (EGC). At greater (>150-200 m) water depths the WGC entrains warmer, saline Atlantic water-masses derived from the Irminger Current (IC) (Cuny et al., 2005; Tang et al., 2004). In Ameralik Fjord the depth of the upper boundary of the Atlantic water masses corresponds to the depth of a sill found at the fjord entrance. This makes this site especially sensitive to Atlantic Water variability, as warm, saline water from the IC is only found at this site during periods of expanded IC water inflow into the Labrador Sea and reduced melt-water outflow (Seidenkrantz et al., 2007). (b) Illustration of movements of West Greenland Current, Polar/Melt water Front from before 8200 cal yr BP until 7800 cal yr BP in a transect between DA04-31P in west and DA04-41P in east, in the Ameralik fjord.



1231

Fig. 2. Magnetic susceptibility (MS) from five marine sediment cores.

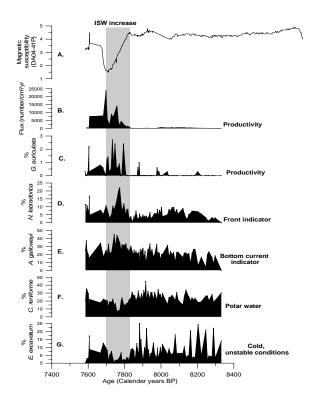


Fig. 3.

1233

Fig. 3. A detailed study of the early Holocene of core DA04-41P. A–E: the frequencies of the most important benthic foraminiferal species $(100-1000 \,\mu\text{m})$ in core DA04-41P. F shows the flux of benthic foraminifera. Due to extreme surface water characteristics associated with meltwater outflow, the planktic foraminiferal fauna in these cores is extremely poor or non-existent. To obtain a statistically qualified dataset we aimed at analyzing at least 300 benthic foraminifera in each sample, but a minimum of 60 specimens for one sample was accepted. The flux of benthic foraminifera was calculated assuming a mean sediment density of 1.8 g/cm³. It has been possible to achieve an ultra-high resolution, 4–15 years/cm of the benthic foraminiferal analysis in core DA04-41P. G shows the MS during the same period. H: the land trace element of Fe (iron), and I: the Ti (titanium), both measured in cps (counts per second ×1000). The X-ray fluorescence data provided us with the chemical composition of the sediment, among others the intensity of the elements iron and titanium, presented here. ISW = Irminger Sea Water.

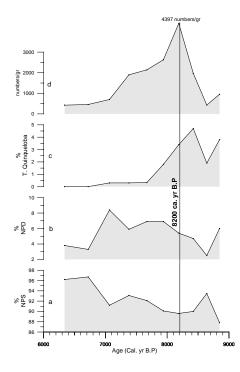


Fig. 4. A detailed study of the planktic foraminifera fauna in core DA04-31P, during the period from 9000–6000 cal yr BP. (a) % of *Neogloboquadrina pachyderma* sinistral (NPS); (b) % of *Neogloboquadrina pachyderma* dextral (NPD); (c) % of *Turborotalita quinqueloba*, and (d) the production of planktic foraminifera (numbers/gram sediment).

1235